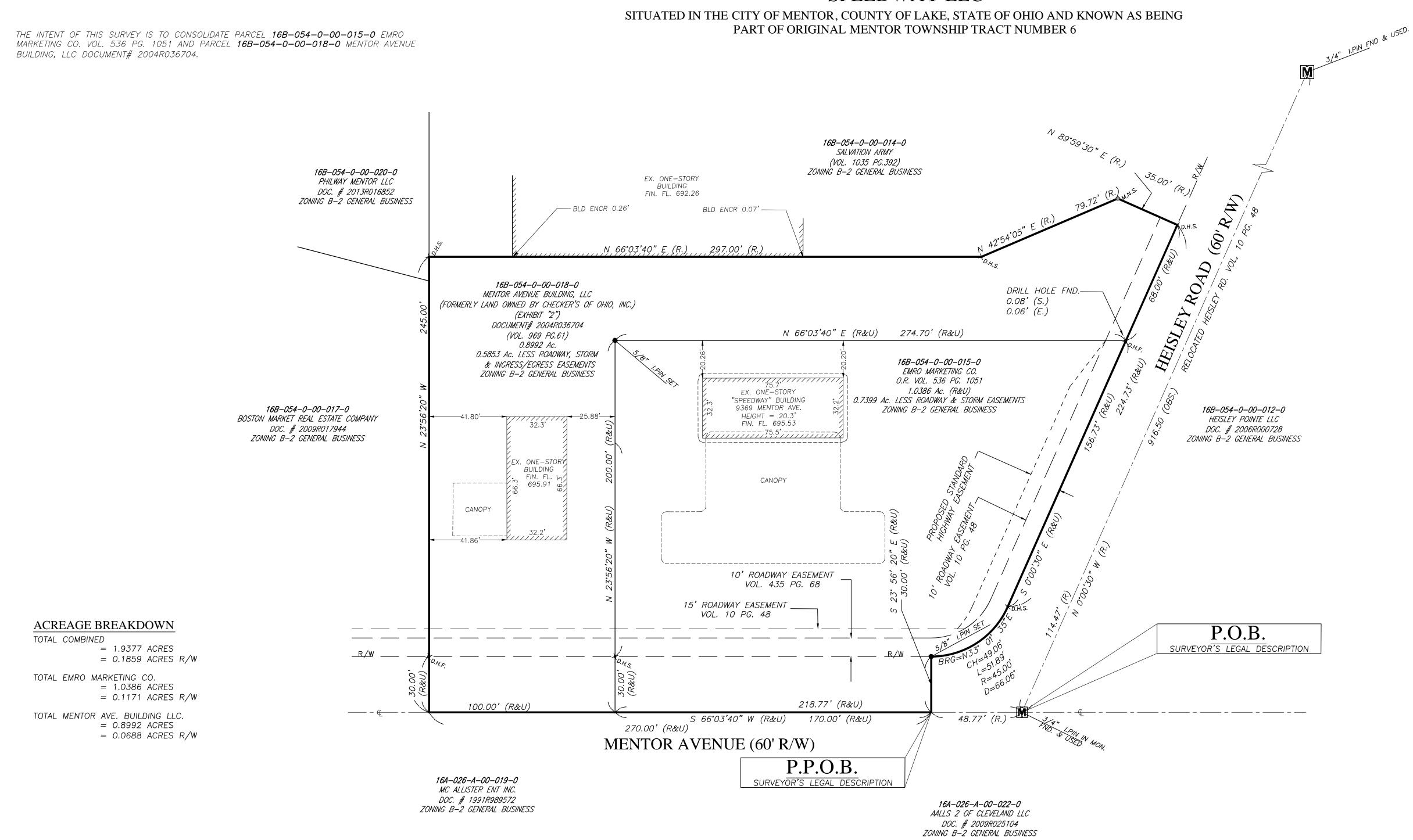
CONSOLIDATION PLAT

PREPARED FOR

SPEEDWAY LLC

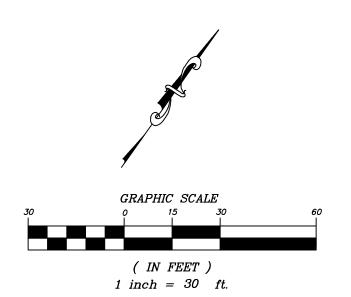


LEGEND

MONUMENT BOX IRON PIN SET IRON PIN FOUND MAG NAIL SET M.N.S. DRILL HOLE SET DRILL HOLE FND X D.H.F. CENTERLINE RIGHT-OF-WAY LINE R/W RECORD R&U RECORD & USED MEAS./M. MEASURED CALCULATED OBS. OBSERVED ENCR. ENCROACHES FND FOUND

REFERENCES

LAKE COUNTY TAX MAP RECORDS LAKE COUNTY DEED RECORDS CITY OF MENTOR ZONING MAP UPDATED JANUARY 2012 PLAT VOL. 10 PG.48 DEED VOLUME & PAGES V435 P64 THRU 68 V475 P1166 V536 P1053 V723 P548 V783 P759 V935 P967 V969 P59 V986 P588 HEISLEY ROAD RW PLANS BY CT CONSULTANTS LAKE COUNTY ENGINEERS RECORDS




THIS IS TO CERTIFY THAT THIS MAP OR PLAT AND THE SURVEY ON WHICH IT IS BASED WERE MADE IN ACCORDANCE WITH CHAPTER 4733-37 OF THE OAC AND MEETS ALL REQUIREMENTS WITH REGARDS TO MINIMUM ANGLES, DISTANCE AND CLOSURE FOR THIS CLASS OF SURVEY. THE FIELD WORK WAS COMPLETED ON MARCH 15, 2014.

BASIS OF BEARINGS:

A PORTION OF THE CENTERLINE OF HEISLEY ROAD WHICH WAS ASSUMED TO BE NORTH 03°07'20" WEST BASED ON A SURVEY BY QUENTIN HIMEBAUGH, P.S. NO. 6820 DATED APRIL, 1989

AS SURVEYED IN MARCH OF 2014



3/15/2014





FIELD	CHECKED	DRAWN	CONSOLIDATIO	NI
AWH	ТМН	AWH	CONSOLIDATIO DI A T	1 \
SCALE	HORIZ. 1 VERT.	1" = 30' NA	SPEEDWAY STATIO	Ν
JOB	RLBA14003		9369 MENTOR AVENUE, MENTOR TWP.,	
DATE	MARCH 2	014	LAKE CO., MENTOR, OHIO	
SHEET 1 OF 1				UNIT 5402

PREPARED BY:

W: landmarkprogroup.com E: info@landmarkprogroup.com

P: 440-635-6026